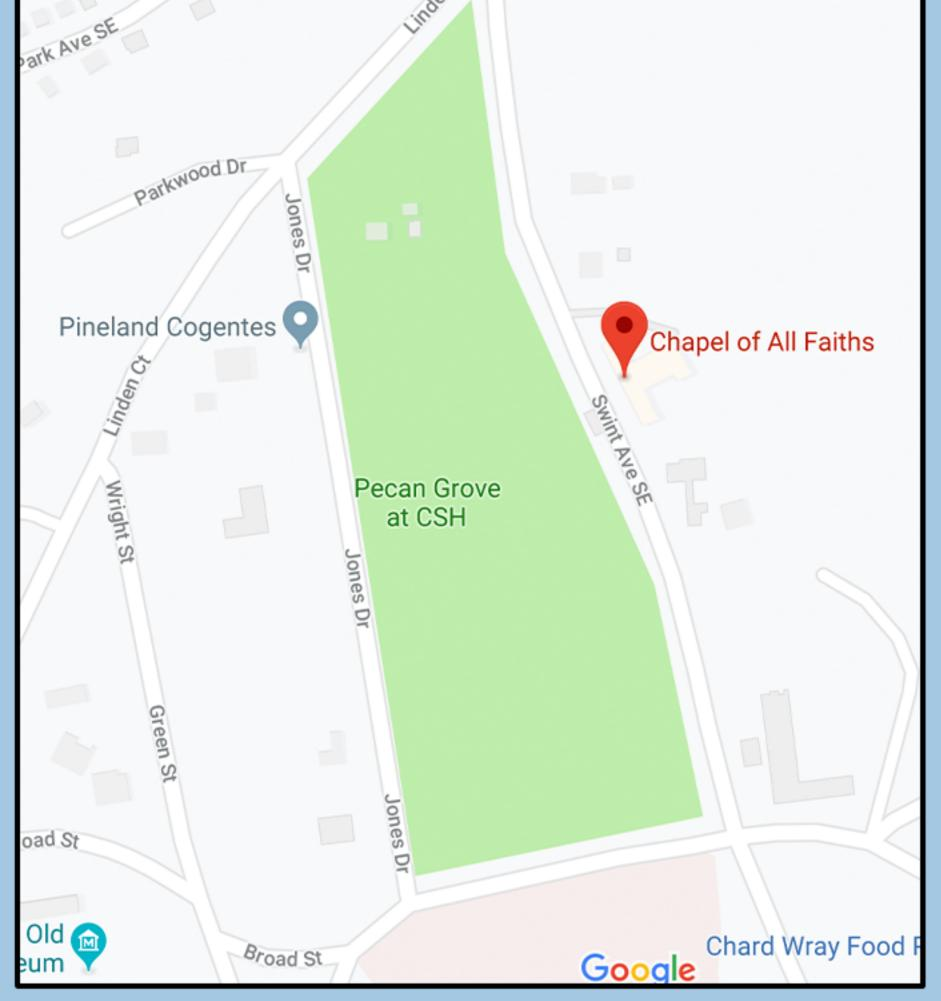
## Start Tour - Powell

Parking Lot

Park near water fountain at Powell





## Stop 1 - Jones Building

Take a left out of Powell Parking then turn right on Jones Dr

Stop in front of Jones building.

Proceed N on Jones, take right at Linden Ct., then right on Swint Ave.

# Stop 2 - Green Building

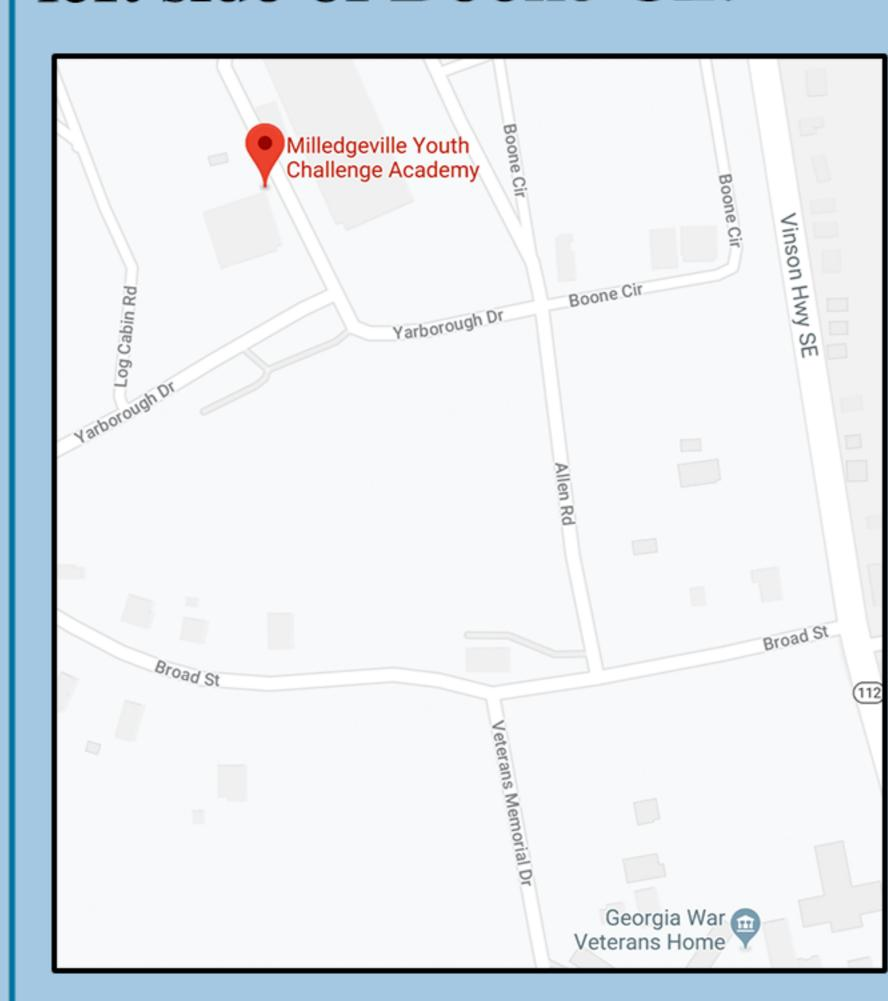
Stop in front of Green bldg on Grove side of road.



#### Stop 3 - Boland/Boone

depart Green, take left at traffic light and another left on Yarbrough.

Park in parking area on left side of Boone Cir.



Depart stop 3 and proceed around Boone Cir, take left on Allen Dr, then right on Broad. Take left on Veteran's Memorial to Stop 4

### Stop 4 - War Vets

Park in parking lot on left of street.



#### Stop 5 - Freeman

From Vet Home, go to end of Veteran's Mem Dr, circle the tree in front of the Howell Bldg and go east on Mobley to Garrard. Proceed to parking area behind the Freeman Bldg.





After Freeman, go to end of Garrard Dr, take a left and pull into area on right side of Laboratory Rd.

#### Stop 6 - Rivers

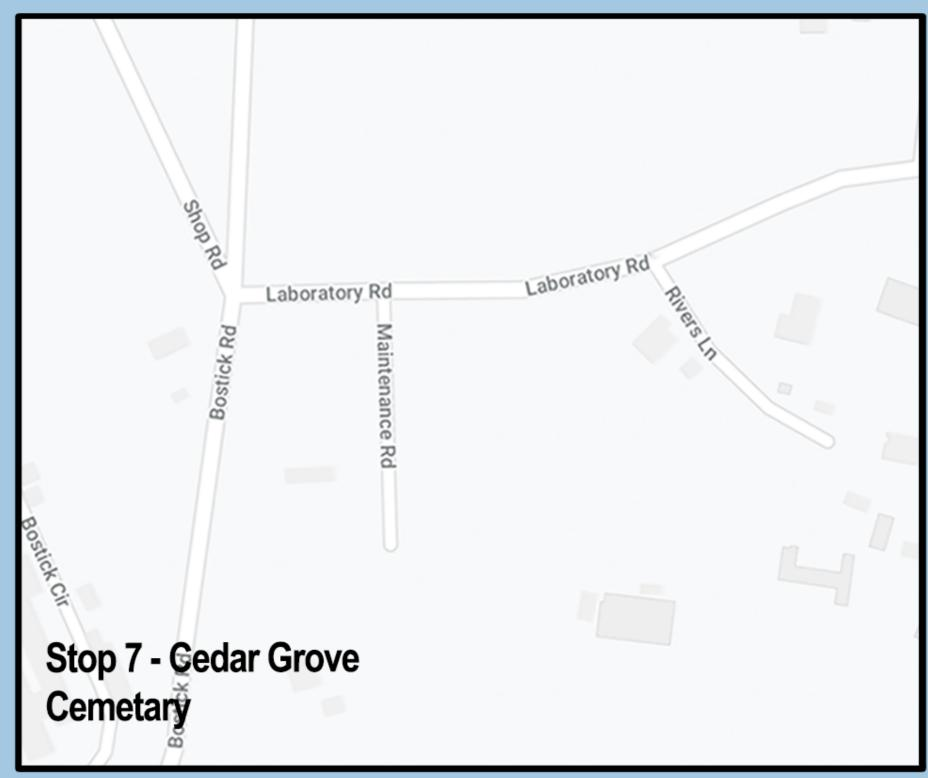
From Rivers, drive west to end of Lab Rd. Turn left on Bostick. Follow to Lawrence Rd, turn rt then left on central Shop Rd.



#### Stop 7 - Cedar Grove

Park next to Gate, Marker and Gazebo. You may get out and walk to Angel Statue, but stay on the dirt track, watch for snakes.

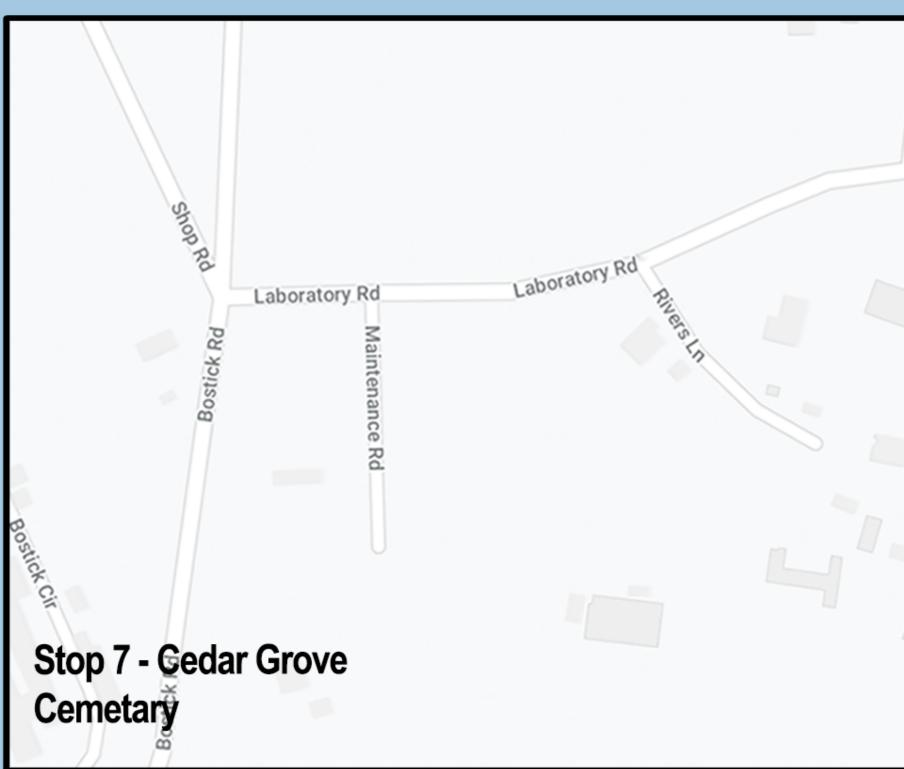






#### Stop 9 - The Depot

Depart stop 8 via Swint to Bypass Rd, right on Shop Rd, then right again on Lawrence. Take a left at the 3-way intersection and pull into the Depot parking lot. The final stop.

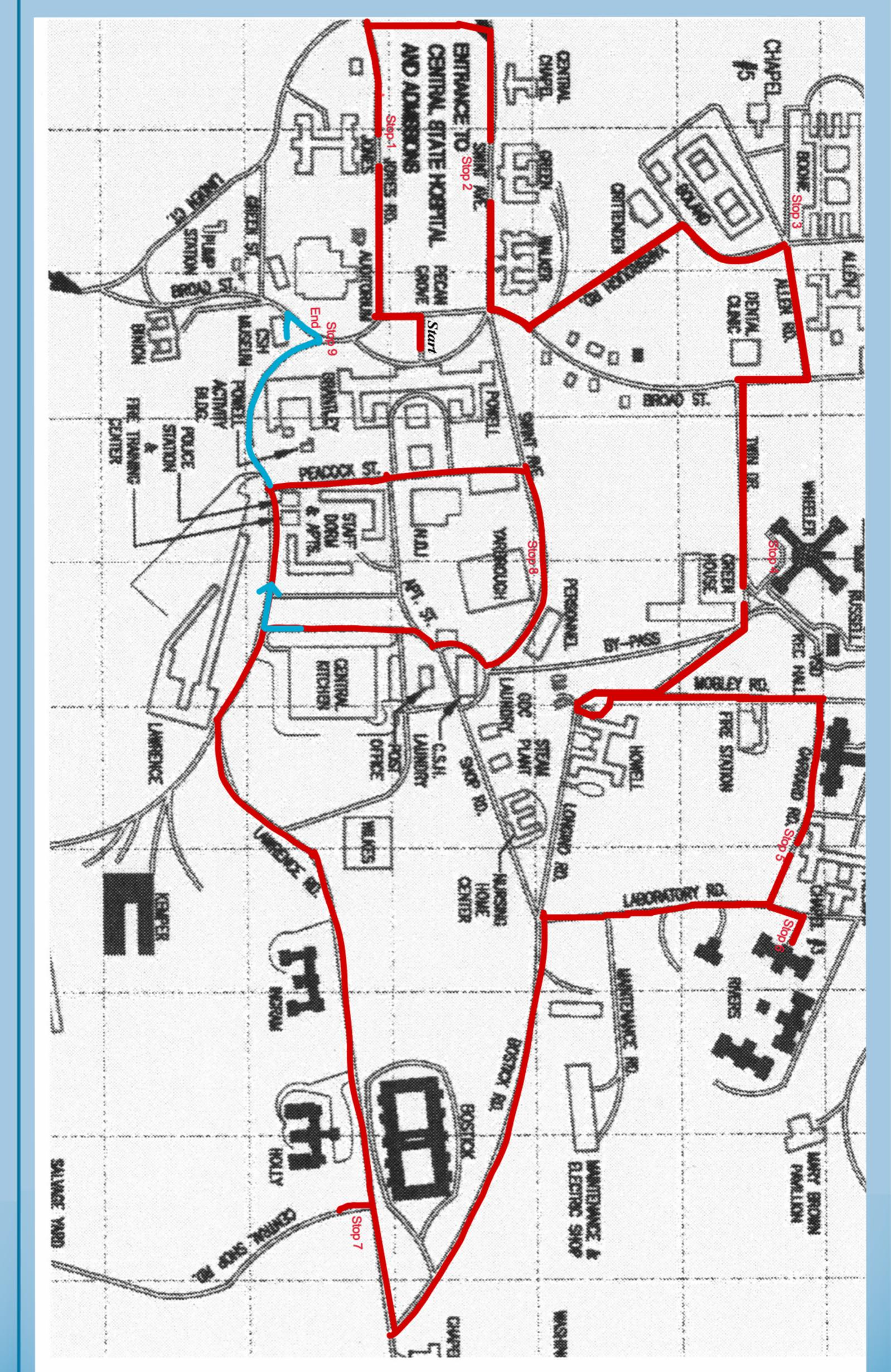



#### Stop 8 - Yardbrough Bldg

After Cemetery, drive north on Lawrence, take a right on Peacock then take a right on Swint Ave. Park in front of Yarbrough









This self-guided driving tour highlights the historic buildings of Central State Hospital's (CHS) campus and mentions important people from CSH past as well as the significance of certain periods in CSH history.

To take the tour, follow the maps contained in this brochure and scan the QR codes with your phone to receive narration about each stop. Ideally, you should pair your bluetooth to your car's audio system.

Support for this project

